Wildlife and Countryside Act 1981 Bracknell Forest Borough Council: Second Consolidated Definitive Map of Public Rights of Way



Relevant Date: 1st January, 2013

DEFINITIONS

----- Footpath

A highway over which the public have a right of way on foot only.

----- Bridleway

A highway over which the public have a right of way on foot, on horseback and leading a horse and pedal cycles (including mountain bikes).

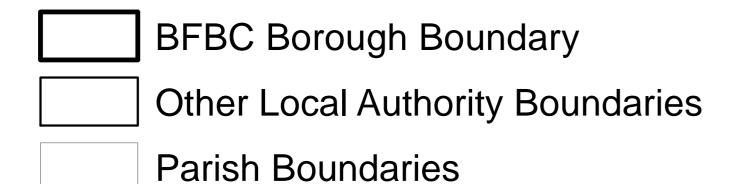
A highway over which the public is entitled to travel on foot, horseback and with non-mechanically propelled vehicles (such as pedal cycles and horsedrawn vehicles).


Variation Name of the All Traffic Name of

A highway over which the public have a right of way for vehicular and all other kinds of traffic (unless restricted by a Traffic Regulation Order) but which is used by the public mainly for the purposes for which footpaths and bridleways are used, i.e. walking, cycling or horse riding.

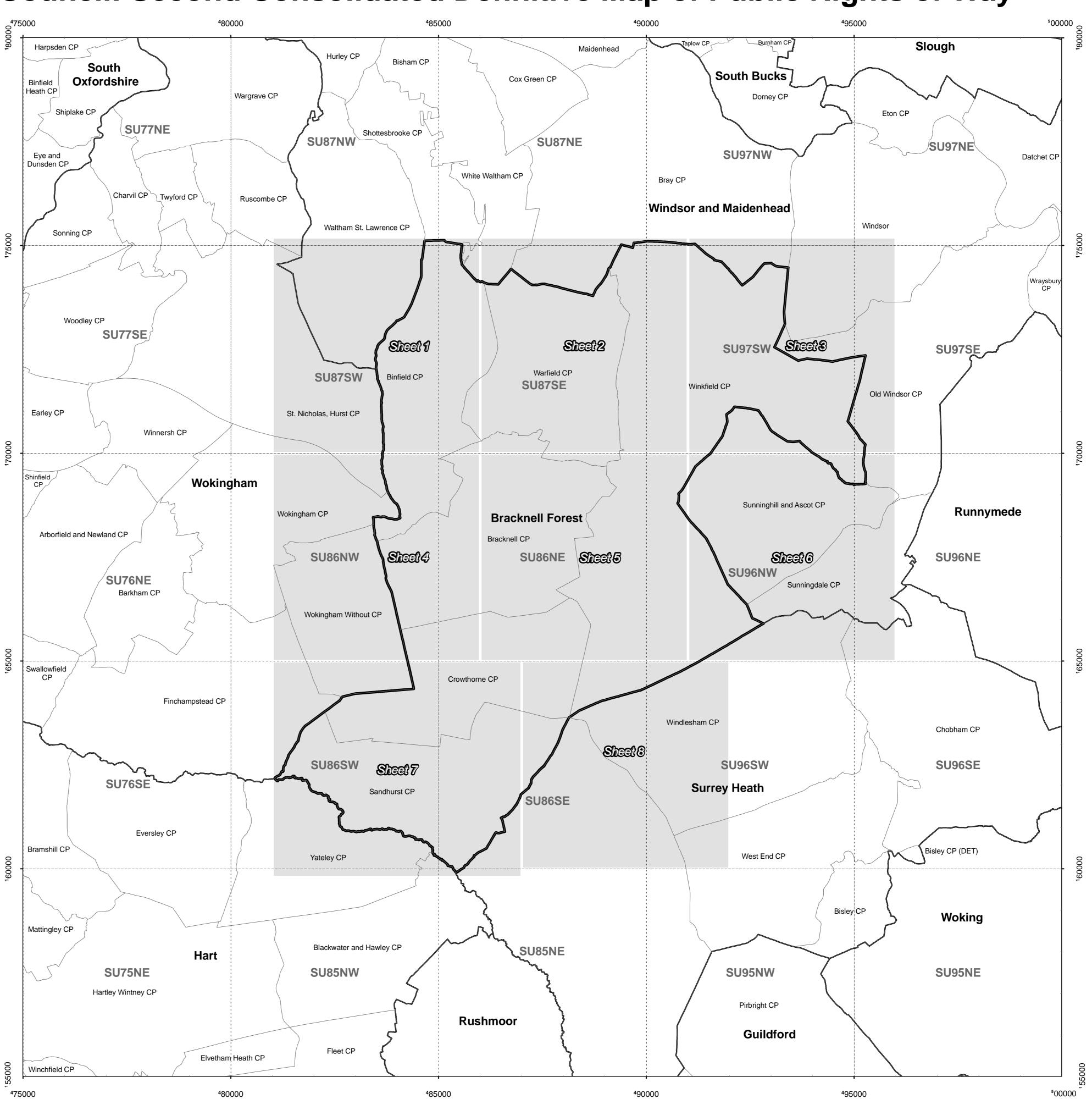
This document should be read in conjuction with the Second Consolidated Definitive Statement and subsequent Modification Orders published after the 1st April 2013.

Administrative Boundaries





© Crown Copyright and database rights 2012 Ordnance Survey 100019488.



mose looking to buy a property of make a planning application are advised to consult the nard copies of the Map and S which are available for inspection free of charge at Bracknell Forest Council's office in Time Square, Bracknell.